## LRA's P-eTD System

2020.12.11

## Outline

- What is PHILARIS encoded Techincal Description (P-eTD) System?
- P-eTD Objective
- P-eTD Benefits
- P-eTD Submission Process in RD
- Uploading of P-eTD in LRA-CO
- Processing of Transaction at RD
- Installation of P-eTD System

# What is P-eTD?

PHILARIS encoded Technical Desription

# P-eTD

This is a system that allows clients to submit Philaris Encoded Technical Description (PeTD) corresponding to plans they have submitted for registration in the different "LIVE" Registry of Deeds.

# **P-ETD Objectives**

# **P-ETD Objectives**

 To address the voluminous transaction submitted in the Registry of Deeds

 To help the developers for more faster processing of transactions

# **P-eTD Benefits**

## **Benefits**

• Faster turn-around time

• Less Error

• More accurate data

### LRA Issuances

- LRA Circular No. 33-2017 with subject "Mandatory Requirement for the Submission of Encoded Technical Description ("eTD") for DENR-Approved Plans Submitted for Registration in the various Registries of Deeds"
  - Published in Philippine Daily Inquirer on November 6, 2017

## **LRA Issuances**

 LRA Circular No. 04-2020 with subject "Mandatory Requirement for the Submission of Encoded Technical Description ("eTD") for DENR-Approved Plans Submitted for Registration in the various Registries of Deeds"

# HOW TO AVAIL P-eTD System?

# **REMINDER!!!**

- The use of P-eTD System is Free.
- Registrant/Developers/GEs will need to undergo the Accreditation Process



# **P-eTD Accreditation Process**

e-Mail

### Developer/G.E



 Acquire and fillout form from Registry of Deeds
Send the original form to LRA etdmailbox@lra.g ov.ph)



Accepts application
form and email the
developer for
verification

Developer shall reply to the email of LRA for confirmation










Send **APPROVED** Accreditation to Developer

etdmailbox@lra.gov.ph

# Submission Process in RD




Reference No : 2020000442-021		Printed Date: 05/06/2020 10:32 48 AM									
BETREIRA NG THIPANS BETREIRA NG THIPANS BAGAMANNA KI STARILANAN ALSAN PATALAN NG LIPAN LANAN KI STARILANAN LANAN KI STARILANAN LANAN LANAN KI STARILANAN LANAN											
Register of Deeds for Queens City ASSESSMENT FORM AND PRYMENT ORDER											
ASSESSMENT FORM AND PAYMENT ORDER Important Notice: The Registered Owner is reminded to upgrade the "Paper Title" to "Computerized Title" (previously called eTitle) to enable the computerization of his/her registry transactions.											
Book: CCV	EPEB No.: 2020003442 EP	PEB Date: 09/06/2020 10:32:22 AM									
Presenter Name Amando Magiolo Jr.	Presenter Address PH1 BSCC										
Title(s) Requested: Registry of Deeds Quezon City		e No. No. of Copies 34579 1									
Transaction Details EPEB No. : 2020000442 Certified True Copy = Tides EPEB No. : 2020000442											
LRA Fees Assessment Fee Type	Fee Description	Amount (PhP)									
Issuance Fee (Certified True Copy East)	For the first two (2) pages	Amount (P1P) 36.00									
Issuance Fee (Certified True Copy Fee)	For each subsequent page(0) (pg 3+)	18.00									
Fee) IT Service - Issuance Fee (Certified True Copy Fee)*	IT Service Fee for the first two (2) pages	160.97									
Feat) If Service - Insuance Fee (Detified True Copy Fee)" If Service - Insuance Fee (Detified True Copy Fee)"	IT Service Fee for the first two (2) pages IT Service Fee for each subsequent page(k) (p	160.57 16.57									
Feat) If Service - Insuance Fee (Detified True Copy Fee)" If Service - Insuance Fee (Detified True Copy Fee)"	IT Service Fee for the first two (2) pages	100.97									
Fee) If Service - Issuance Fee (Certified True Copy Fee) <sup>*</sup> If Service - Issuance Fee (Certified True Copy Fee) <sup>*</sup> Grand Total Fees Ptp T	IT Service Fee for the first two (2) pages IT Service Fee for each subsequent page(0) (2 hree Mundred Eleven And 54/108 eeby	160.57 16.57									



- Developer/ G.E shall submit the Approved Plan and Certified Technical Description to the Registry of Deeds (RD).
- 2. Registry of Deeds shall receive and enter the transaction.
  - Cashier shall collect Fees based on the computed fee by the system
  - Assessment Form and Payment Order (AFPO) and Official Receipt shall be provided to the Developer/GE/Registrant
- 3. Transaction will proceed to TD Encoding module





 Send the archived eTD to LRA's Email at: <u>etdmailbox@lra.gov.ph</u>

- Use the following file name convention: <RDName>\_<EPEBNo>\_<ORNo> for example "Makati City\_201200001\_1002694564"
- Attach the photo copy of OR and TD inventory



5. The LRA - ICTD Secretariat shall send confirmation receipt of the eTDs.

# **Uploading of ETD in LRA-CO**

**Internal Process** 





 LRA ICTD will Process the internal documents to transfer file (.xml) from Unsecured to Secured Area

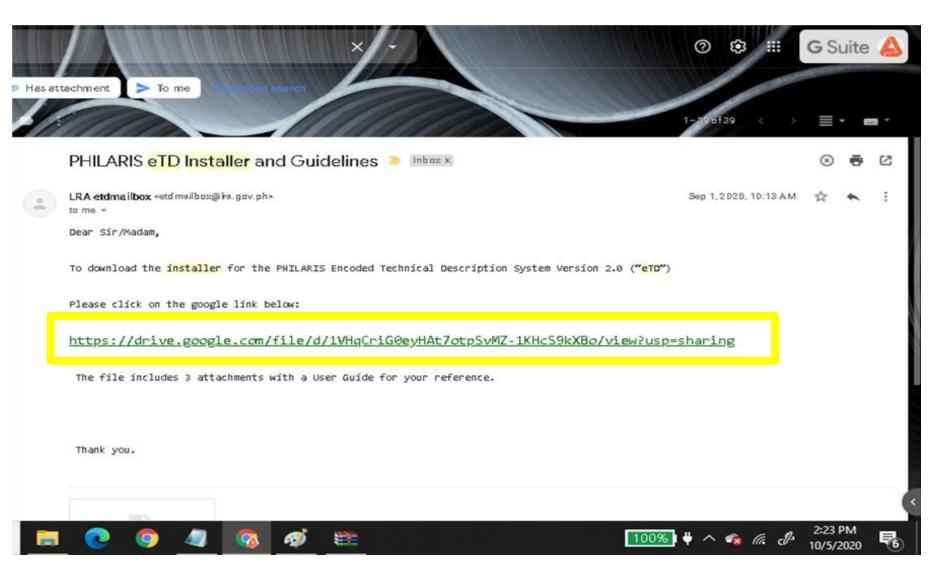




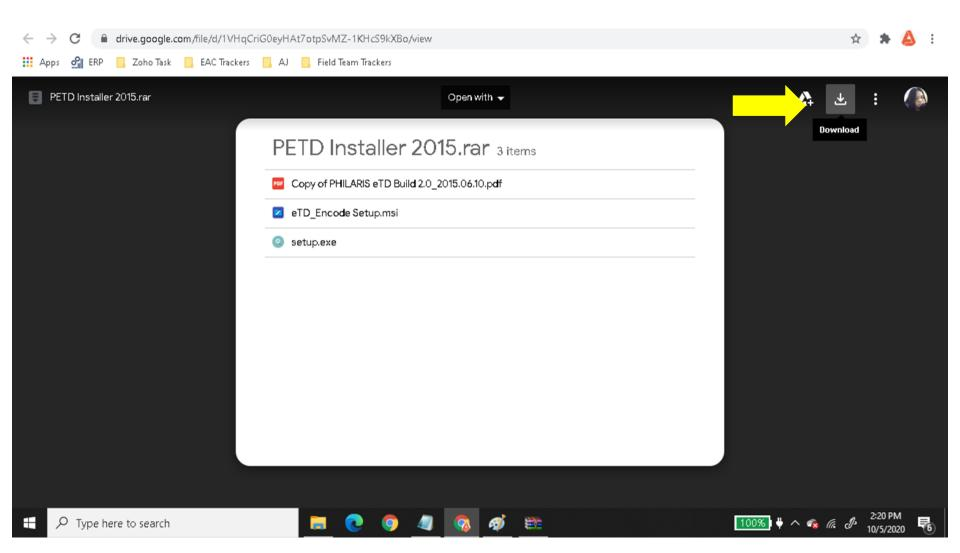
# Processing of Transaction at RD

# How to Install the P-eTD System

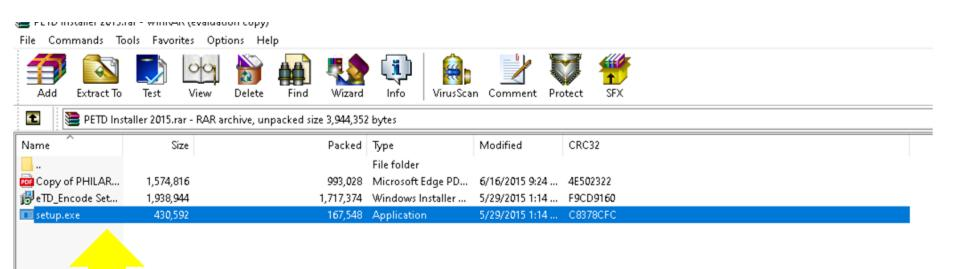
### eMail Received



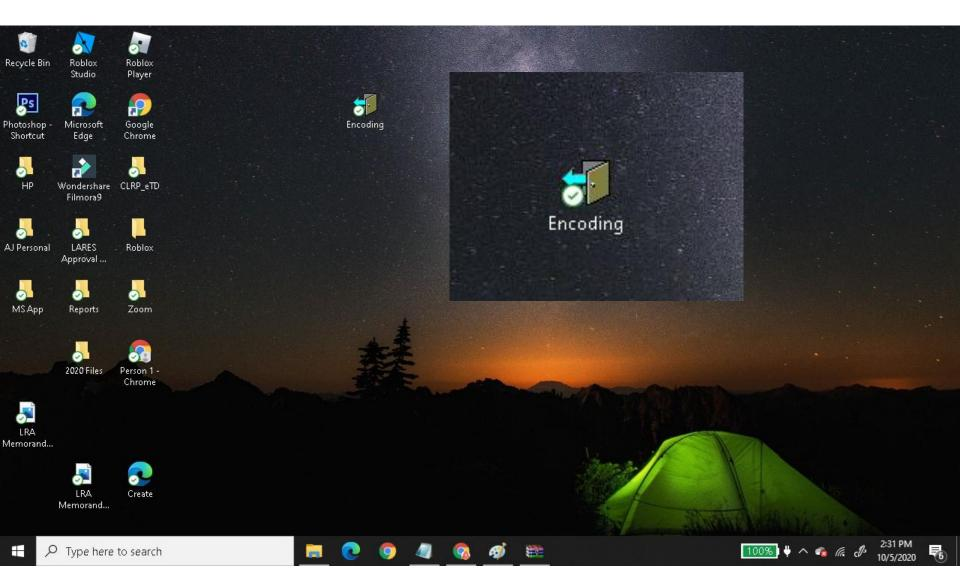
### Download the Attachment



### Download the Attachment



### eTD System Icon



### ᆌ TD Encoding

🜗 TD Encoding					-	٥	Х
Plan Information							۰.
Plan No:	Block No:	Lot No:			NY		
Portion of:					1100		
Location:				TOTAL No. of Lots on Approved Plan :			
Tie Point:				TOTAL No. of Encoded Lots :	0		
Area:		Unit of Measure:	Select $\vee$	TOTAL No. of Lots Remaining :	0		
Description of Corners:			<u>.</u>				
Survey System:							
Bearing:	Select 🗸						
LRC/Record No. :							
Declination:							
Date of Orginal Survey:							
Date of Survey Executed:							
Date of Survey Approved:							
Geodetic Engineer:							
Notes:			A				
noces.			.v.				
Add 1 Corner(s)	📫 🕌 💿 🗸 🍣	Tie Point Coordinate (Local   Platting X 20000 Y 2000		: O Local Coordinates			
: 🙂 🕞 👷							-

^

Тр. Г.,				– ō X
lan Information		[]		
Plan No:	Block No:	Lot No:		ale
Portion of:				
Location:			ТО	AL No. of Lots on Approved Plan :
Tie Point:				TOTAL No. of Encoded Lots : 0
Area:		Unit of Measure:	Select V	TOTAL No. of Lots Remaining : 0
Description of Corners:			A	
Survey System:				
Bearing:	Select 🗸			All information are
LRC/Record No. :				found in the
Declination:				
Date of Orginal Survey:				Approved
ate of Survey Executed:				Technical
ate of Survey Approved:				
Geodetic Engineer:				Description
Notes:			A V	
		Tie Point Coordinate (Loc	al)	
Add 1 Corner(s)	i 듺 📫 🎉 💿 🖌 🤔	Plotting X 20000 Y 2000		ocal Coordinates
<u>بهر</u> ت				

#### 🐗 TD Encoding

🜗 TD Encoding			- D	Х
Plan Information				^
Plan No:	Block No:	Lot No:	ale .	
Portion of:				
Location:			TOTAL No. of Lots on Approved Plan :	
Tie Point:			TOTAL No. of Encoded Lots : 0	
Area:		Unit of Measure:	TOTAL No. of Lots Remaining : 0	
Description of Corners:				
Survey System:				
Bearing:	Select 🗸	This information is		
LRC/Record No. :				
Declination		found in the		┛
Date of Orginal Survey:		approved plan		
Date of Survey Executed:				
Date of Survey Approved:				
Geodetic Engineer:				
Notes:				
notes.			<u>,</u>	
Add 1 Corner(s)	📫 😹 💿 🖌 🤔	Tie Point Coordinate (Local)   Plotting X 20000 Y 20000 Image: Bearing and Distance	ce 🔿 Local Coordinates	
: ២ ២ ២				4
				V

🜗 TD Encoding

–Plan Inform																	^		
	Plan	No: PSD	04-25120			Block	No:		Lo	t No: 327-H(	ROAD)					alla			
	Portio	n of: LOT	327																
	Locat	t <b>ion:</b> Bara	ngay of KAP	ATALAN, I	Municipality o	f SINILOAN,	Province of LAC	SUNA							TOTAL No. of Lots on Approved Plan : 2				
	Tie Po	oint: PLS 3	358, BLLM 1	(KAPATAL	.AN)									TOTAL No. of Encoded Lots : 2					
	A	r <b>ea:</b> 2029	.00				Unit of Measure: Square Meters V							Т	DTAL No. of Lots Remaining	g: 0			
Descrip	tion of Corn	ers:											÷.,						
9	Survey Syst	em: KAP/	ATALAN																
	Bear	ing: True	True																
	LRC/Record	No. :					Ī												
	Declinat	ion:					]												
Date of	Orginal Surv	<b>Yey:</b> JAN	TO FEBRUA	RY 1901			]												
Date of Su	urvey Execu	ted: AUG	JST 11, 201	7			]				Х								
Date of Su	rvey Approv	ved: Nove	mber 22, 20	017			1												
Geo	odetic Engine	eer: RICA	RDO RAPIZ				Please Enter Description of Corners.												
	No	tes:						_					ð						
										Oł	(								
Add 1	Corner(s)			1	0	V [	2) Plotting	X 20	000 Y	20000	🔘 Bea	aring and	Distance	• O Local C	oordinates				
		<u> </u>				× ×			· (		0	,		0					
StartPoint	EndPoint	NorthSouth	Degree	Minutes	EastWest	Distance	Latitude	Departure	LocalNorthing	LocalEasting	Adjoinin	ngDirectio	LotNo	BlockNo	PlanNo		^		
0	1 👖		84	55	W	1441.35	127.71	-1435.68	20127.71	18564.32							- 11		
-	2 S		23	51	E	110.81	-101.35	44.81	20026.36	18609.13	NE		327-G		PSD 04-251200				
	3 S		23	51	E	85.33	-78.04	34.5	19948.32	18643.63	NE		327-F		PSD 04-251200				
3	4 S		23	51	E	180.73	-165.3	73.08	19783.02	18716.71	NE		327-Е		P5D 04-251200		~		
					0 1 0 2 3	,				Area(E Area(C Area D TiePoir	ncoded compute ifferend nt ( Eas rture : -	) : 2029 ed) : 20 ce : 0.9 ting = 2	9 Squar 29.96 S 600000	quare Me )0000003	ter 36 Square Meter = 20000 )	11-75 AM			
$\pm$	О Туре h	ere to se	arch				. 💽	9	🔼 🖉						100% 🛛 🦊 🗸	^ ॡ ( c) 11:26 AM	5		

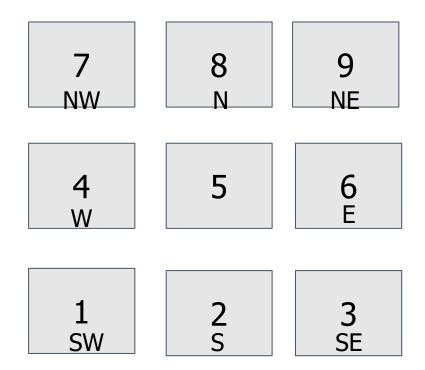
- 0

Х

### Sample Technical Description

Lot Description :			
Line	Bearing	Distance	
Tie Point-1	N 84 ° 55 ' W	1441.35	
1-2	S 23 ° 51 ' E	110.81	
2-3	S 23 ° 51 ' E	85.33	
3-4	S 23 • 51 ' E	180.73	
4-5	S 02 • 47 ' E	6.36	
5-6	S 44 ° 25 ' W	3.24	
6-7	N 23 • 51 ' W	84.70	
7-8	N 23 • 51 ' W	98.52	
8-9	N 23 ° 51 ' W	105.87	
9-10	N 23 • 51 ' W	97.81	
10-1	S 85 • 12 ' E	6.03	

### Numerical Keypad with Corresponding Directions



	ding														-	ð	Х		
	Portion o	of: LOT 5, BLOC	< 6, PCS-04	000926											nco				
	Locatio	n: BARRIO OF	LMANZA, L	AS PINAS CIT	/, METRO MAN	ILA, ISLAND LU	ZON				Т	OTAL No. o	f Lots on Approved	Plan: 1					
	Tie Poin	t: BLBM NO. 1,	BO.OF PAM	PLONA, MUNI	CIPALITY OF LA	AS PINAS						TOTAL No. of Encoded Lots : 0							
	Are	a: 3050				Uni	t of Measure:	Square Mete	rs	~		TOTA	L No. of Lots Remai	ning: 1					
Descrip	tion of Corner	s: CORNERS 1	14 & 17 AR	e marked ol	D P.S. CYL. CO	NC. MONS. 15	X60 CMS, AND T	HE REST ARE P	S. CYL.CONC	MONS, 15X40 CMS,	~ _								
9	Survey Systen	n:																	
	Bearin	g: True			~														
I	LRC/Record No	<b>b.:</b> N-28594																	
	Declinatio	n:																	
Date of	Orginal Surve	<b>y:</b> N.12-14, 195	9, APRIL 15	, 29126, MAR	CH 15, 19, 26														
Date of Su	urvey Execute	d: JULY 15, 202	0																
Date of Su	rvey Approve	d: SEPT. 23, 20	20					_											
Geo	odetic Enginee	r: MARILOU LE	AZPI																
	Note	s:									~								
		Tie Point Coordinate (Local)																	
11 21				_			TIC FOIL	coordinate	(LOCal)										
Add 21	(rnes)	<b>4</b>	<u></u>	8	<b>V</b>	Platting	X 2000		20000	Bearing and Display the second sec	stance ()	Local Coor	dinate <i>s</i>						
Add 21		the sector of th	e Minute	s EastWest	V R	Plotting Latitude	X 2000	0 Y 2			stance () LotNo	Local Coor	dinates PlanNo	_	_		^		
			ee Minute		Distance 3593.09	Latitude	X 2000	0 Y 2	20000								^		
ChartDoint 0		the South Degr		s EastWest			X 2000	0 Y	20000 LocalEasting								^		
ChartPoint 0 1 2	f dPoirt Ale	ubSouth Degr 39		s EastWest			X 2000	0 Y	20000 LocalEasting								^		
ChartPoint 0 1 2 3	BPoin     Mon       1     S       2     S       3     S       4     S	ubSouth Degr 39		s EastWest			X 2000	0 Y	20000 LocalEasting								<		
ChartPoint 0 1 2 3	1 S 2 S	ubSouth Degr 39		s EastWest			X 2000	0 Y	20000 LocalEasting										
ChartPoint 0 1 2 3	BPoin     Mon       1     S       2     S       3     S       4     S	ubSouth Degr 39		s EastWest			X 2000	0 Y	20000 LocalEasting										
ChartPoint 0 1 2 3	BPoin     Mon       1     S       2     S       3     S       4     S	ubSouth Degr 39		s EastWest			X 2000	0 Y	20000 LocalEasting										
ChardPoint 0 1 2 3	BPoin     Mon       1     S       2     S       3     S       4     S	ubSouth Degr 39		s EastWest			X 2000	0 Y	20000 LocalEasting										
ChartPoint 0 1 2 3	BPoin     Mon       1     S       2     S       3     S       4     S	ubSouth Degr 39		s EastWest			X 2000	0 Y	20000 LocalEasting										

### Sample Technical Description

#### **Boundaries** :

	Line	Direction	Adjoining Lots/Features
	1-2	NE	Lot 327-G, PSD 04-251200
	2-3	NE	Lot 327-F, PSD 04-251200
	3-4	NE	Lot 327-E, PSD 04-251200
	4-5-6	SE,SW	Lot 9505, CAD 549-D
	6-7	SW	Lot 327-D, PSD 04-251200
	7-8	SW	Lot 327-C, PSD 04-251200
	8-9	SW	Lot 327-G, PSD 04-251200
	9-10	SW	Lot 327-A, PSD 04-251200
	10-1	NE	Lot 9510, CAD 549-D
Tie P	oint :	PLS 358	B, BLLM 1 (KAPATALAN)

ᆌ TD Encoding

-Plan Inform																				٨
	Pla	an No: PSD 0	4-25120			Block N	o:		Lo	ot No:	327-H(R	OAD)						alu		
	Porti	on of: LOT 3	27															NUC		
	Loc	ation: Baran	gay of KAP	ATALAN, N	Aunicipality o	of SINILOAN, P	rovince of LAG	SUNA						TOTAL No	. of Lots on Approve	d Plan :	2			
	Tie I	Point: PLS 3	58, BLLM 1	(Kapatal)	AN)										TOTAL No. of Encode	d Lots :	2			
		Area: 2029.	00				Un	it of Measure	Square Met	ters		~		TC	TAL No. of Lots Rem	aining :	0			
Descrip	otion of Cor	mers: ALL P	OINTS REF	ERRED TO	ARE INDICA	ATED ON PLAN	AND MARK OF	N THE GROUND	BY PS.CYL.CO	NC.MON	IS		\$							
	Survey Sys	stem: KAPA	TALAN																	
	Be	aring: True	True																	
	LRC/Recor	d No. :																		
	Declina	ation:																		
Date of	Orginal Su	rvey: JAN T	O FEBRUAR	RY 1901																
Date of S	urvey Exec	uted: AUGU	ST 11, 201	7																
Date of Su	rvey Appro	oved: Nover	nber 22, 20	)17																
		neer: RICA							7											
		otes:											Â							
Add 1	Gaugarta			1			) 		nt Coordinat	_	-	R R	1.0.1	<u> </u>						
	Corner(s)				8	V K	Plotting	X 200	UU Y	20000	,	Bearing and	1 Distance	C Local Co	ordinates					
StartPoint	EndPoint	NorthSouth	Degree	Minutes	EastWest	Distance	Latitude	Departure	LocalNorthing	g Local	Easting	AdjoiningDirectio	LotNo	BlockNo	PlanNo				^	]
0	1	N	84	55	W	1441.35	127.71	-1435.68	20127.71	18564	4.32									
1	2	S	23	51	E	110.81	-101.35	44.81	20026.36	18609	9.13	NE	327-G		PSD 04-251200					
2	3	S	23	51	E	85.33	-78.04	34.5	19948.32	18643	3.63	NE	327-F		PSD 04-251200					
3	4	S	23	51	E	180.73	-165.3	73.08	19783.02	18716			327-Е		PSD 04-251200				×	
: 🖽 🗜	) 1990				И					H	rea( U rea Di	omputea): 20 fference : 0.9	129.96 S	quare Mei	er 6 Square Meter				^	
					2					T	iePoin	t ( Easting = 2								
					$\mathbb{N}$					Σ	Depar Latitu	ture : -0.01								
				<b>A</b> 3					Li	inear	Error of Clos		01 Meter							
					R.					Perimeter : 779.4 Meter								v		

\_

٥

Х

# Thank you!